TrailTale Introduction





The TrailTale Story



A Popular Mobile Phone Application



Providing two services:

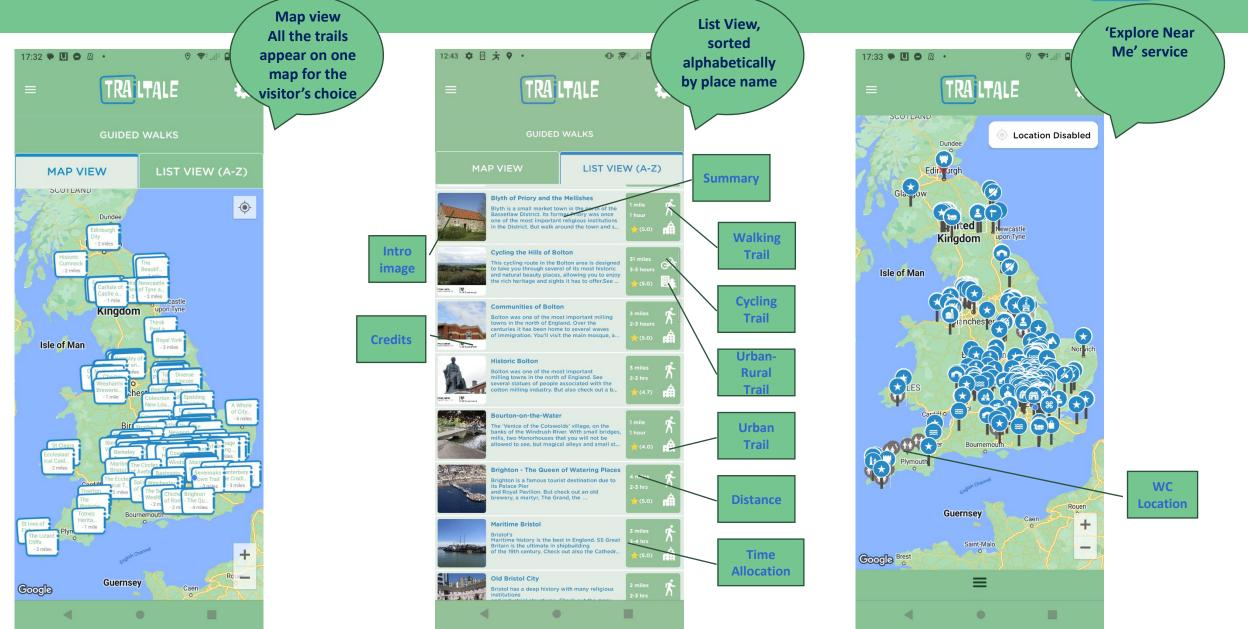
- Guided Walk Routes in GB 142 routes
- 'Explore Near Me' a GPS based service displaying all the Points of Interest around the user's location – about 3000 points, in or around 132 places in GB

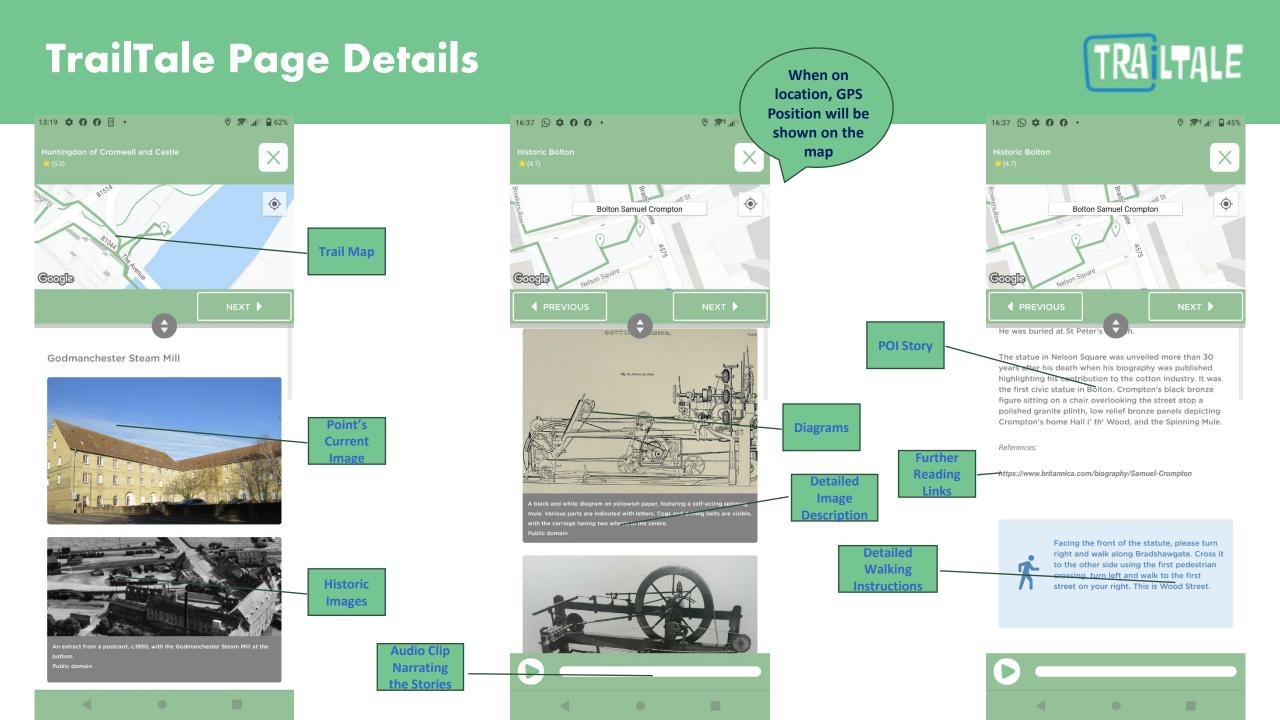
Excellent reviews:

"Wonderful free app. So simple. It guides you to interesting corners and sites off the beaten track and doesn't try and sell you stuff. Refreshingly generous in spirit."

TrailTale Route Coverage

TRA LTALE





Our Proposal to Towns



Let us use our experience and excellent platform to develop and host an informative and enjoyable heritage trail taking the visitors via the High Street and local attractions



We will undertake the following to complete the work:

- Research the town to find the best route
- Travel to the town to take the necessary photos, and confirm the suitability of the route
- Write the story behind each of the points (200-400 words typically)
- English proof the stories using an external expert
- Source additional images where appropriate
- Source the location for each point
- Upload the information onto the TrailTale repository
- Assemble the route and publish it
- Host the route on the TrailTale app



Promote the routes via our campaigns, blogs and website



Provide a very cost effective product, using economy of scale if several routes are needed



Make it exceptionally quick, each route development as listed above is delivered within four weeks

Why TrailTale?



The only mobile phone app dedicated to publishing routes for smaller cities, towns and villages

It is free to download and use

Simple to use

TrailTale's routes and stories are more informative than any of its rivals

Theme selected POIs



Û

•

95

All the other apps are focused on London, and the main tourist cities

Other apps charge to download, or use each of the trails. A free app generates significantly more downloads, creating a more positive vibe with users

Within a couple of clicks the user is taken to their desired route, or find individual points of interest

Our carefully selected POIs and stories that we tell, make it the most enjoyable guided walks app

There are 15 categories from which the user can select their preferred themed points of interest, including – Military affiliated, Child centred activities, Nature points, Royal stories, Film locations, Transportation and Art venues


To Summarise



iii ¢ TrailTale We can do that We have the TrailTale covers TrailTale is a technology very cost expertise, small cities, free, popular provides the knowledge and effectively, and towns and and enjoyable infrastructure deliver a typical passion to do the villages in GB, mobile phone to scale up, in a route within 4 same for the rest which none of арр performant and weeks our rivals do of GB's towns secure manner and villages

Thank you





www.trailtale.co.uk TrailTale@fast-track-euro.co.uk